Have you ever wondered where your family homestead was in Southern Alberta?

Maybe you'll find their name on one of these old maps.

Alberta Homestead Maps - circa 1918

General Areas Covered on Each Map in #28 of 1918 Series:

Map #59 - Township 19 & 20 — Range Range 19, 20 & 21 — Majorville, Milo

Map #59A - Township 21 & 22 — Range Range 19, 20 & 21 — Hants, Crowfoot, Towers, Cluny, Granta

Map #60 - Township 19 & 20 — Range 22, 23 & 24 — Queenstown

Map #60A - Township 21 & 22 — Range 22, 23 & 24 — Phidias, Gleichen, Barstow, Stobart

Credit: Cummins Rural Directory Map

1918 Maps 05/04/2007 09:43 AM

Would you like to see what the area looks like today?

Any parcel of land in Alberta can be located by its legal land description which is based on the Alberta Township Survey system. It is a grid network dividing the province into equal-sized parcels of land.

On a side column of the map you will find the Township (Tp) number.

Provide us with the **township number** (on the side column) and the **range number** (R - on the bottom of the map) **along with the name you are interested in**.

Send a check for \$30 U.S. (\$35 Can.) and \$10 U.S. \$12 Can.) for each additional name to:

Historical Research Centre

1115-8 Ave. S.

Lethbridge, Alberta, Canada T1J1P7

Phone 403 328 3824

We will send you in jpeg form: (or hard copy if you prefer snail mail)

- 1 —A topographical map view of the area.
- 2 A google earth view from space of the area today
- 3— Directions on how to reach the site

Check out the next page to see an example.

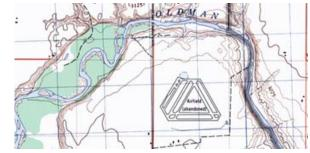
1918 Maps 05/03/2007 10:09 AM

Here is an example of what you get:

Let's say you wanted to find the site of the old Pearce Air Base where air crew from across the British Commonwealth were trained during World War II.

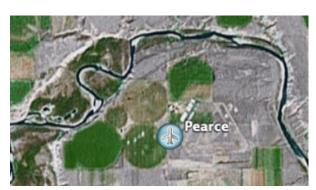
Once you tell us the township and the range numbers we will send you the following in jpeg form. (or hard copy if you prefer snail mail)

1 — A topographical map view of the area.



2 — A google earth view from space of the area today

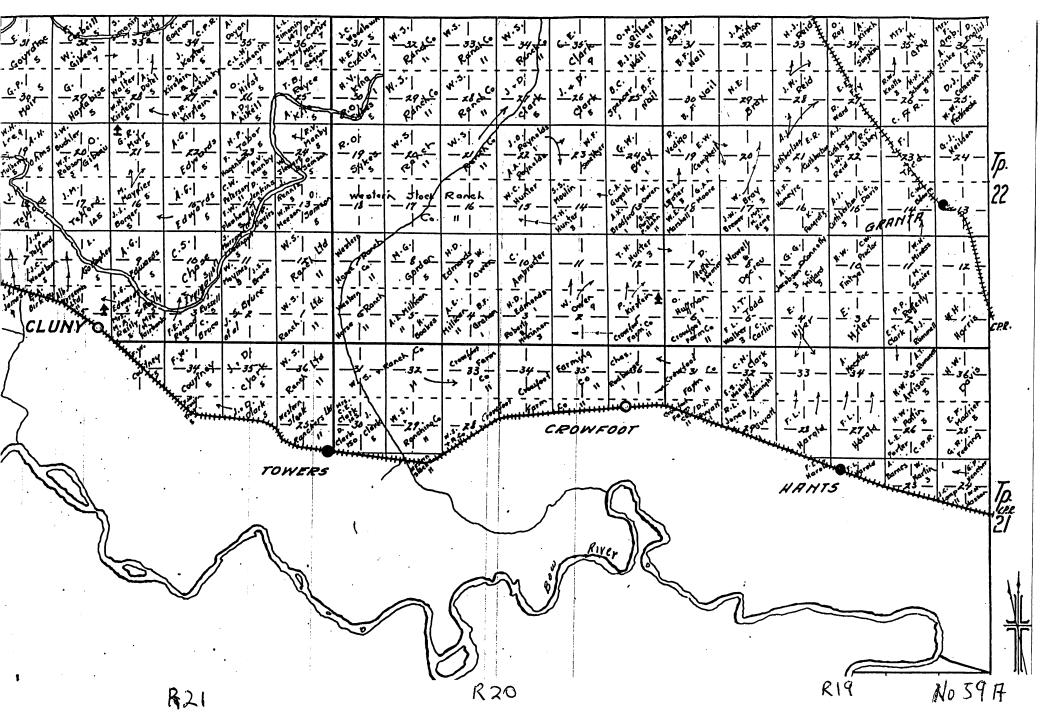
3 — Directions on how to reach the site





	BLACK	FOOT 1.R. Nº 146		36 - 36 - 1 26 - 26 - 1 - 24 - 7p.
- 18 3 cree - 17 3 cree - 1 198 - 2 19	- 1 - 1 - 1 - 1 - 1 - 1 - 1 - 1 - 1 - 1	100 01 100	2 2 2 2 2 2 2 2 2 2 2 2 2 2 2 2 2 2 2	-15-rac -14-rac -120 -15-rac -14-rac -1215-rac -1215
		1 1 2 2 2 2 2 2 2 2		-343536- -343536- -272625- -272626-
Printer land from land from land land land land land land land land	de la			19 Cummins Model: 14059

ί



- 1 0,	1. 4 miles 5 miles 1 m	10 p. R. 10	100 100	3/Nº - JZ -]		
-10 popular 1 po		ishural ares a re helicity	1. 110 1 1 1 1 1 1 1 1 1		A STATE OF THE STA	
price C. ster Delator Hairblush Delator Delator Hairblush Delator Dela	11		Manual land All Manual land All Manual land land land land land land land la	10	Jahouldier Japiley	
	1. 1. 1. 1. 1. 1. 1. 1. 1. 1. 1. 1. 1. 1	1 - 1 - 1 - 1 - 1 - 1 - 1 - 1 - 1 - 1 -	Children Copy out Walled 3		1 10 100 100 100 20 20 20 20 20 20 20 20 20 20 20 20 2	
C C C C C C C C C C	1 (6 1/e7 17 1/e/e/e 2 1/e		1 1 1 c c 1 c	ogk R Note Negret 10 PM	6 4 1 1 1 1 1 1 1 1 1 1 1 1 1 1 1 1 1 1	
Gorbert State Stat		House Mary	- 9 C - 8 1 C - 6 1 1 1 1 1 1 1 1 1 1 1 1 1 1 1 1 1 1	response control of co	graph 1 graph graph 1 JD 1600/	
[0]	4 <u></u>	1 6.0 T 1000 H	15 0 0 1 1 1 1 1 1 1 1 1 1 1 1 1 1 1 1 1	1 0 0 0 0 0 0 0 0 0 0 0 0 0 0 0 0 0 0 0	1 6 6 10 0 5 95 10 W 9 10 10 10 10 10 10 10 10 10 10 10 10 10	
1 0 0 0 0 0 0 0 0 0 0 0 0 0 0 0 0 0 0 0		10 1 1 1 1 1 1 1 1 1 1 1 1 1 1 1 1 1 1			6 x7 d1 0 0 0 0 0 0 0 0 0 0 0 0 0 0 0 0 0 0	
1 1 1 1 1 1 1 1 1 1	1		عرا _ ا _ ا _ ا _ ا _ ا _ ا _ ا _ ا _ ا _		10 M 6	
1 1 1 1 1 1 1 1 1 1 1 1 1 1 1 1 1 1 1	Poly of Parish P	14 04 18 mass Call o 19 19 19 19 19 19 19 19 19 19 19 19 19		490 100	porte store store	
C C C C C C C C C C		1. R. \ au''	6 1. Rep. 2 100 17 100 100 100 100 100 100 100 100	- + 2 - - + 2 -	- 1	
Topologic France Senter C. Backey Legist Legist C. Backey Legist	THE TO SOLUTION A CALCARY	- s - Booky Stary	Cord	To be the second of the second	J. Hotelo College College	
R24 3 GASSANO S. SUND CREEK 1 VULCAN R. 23 W. of 4th M. R. 22 CUMMINS 100 CO. Nº 60						

